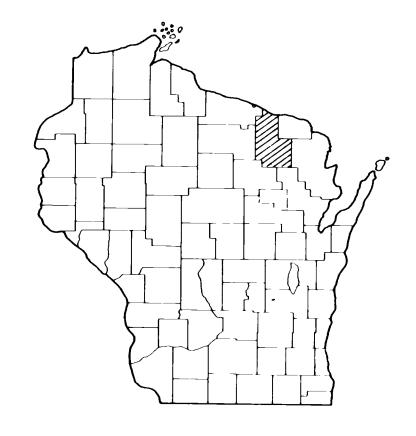


#### Index of Sheets

Sheet No. 4.2 Title
Sheet No. 4.1 SC ED LE OF LANDS A DISH ED SKEL HEET
Sheet No. 4.1 PLANA PARKEL A EE'



STATE OF WISCONSIN

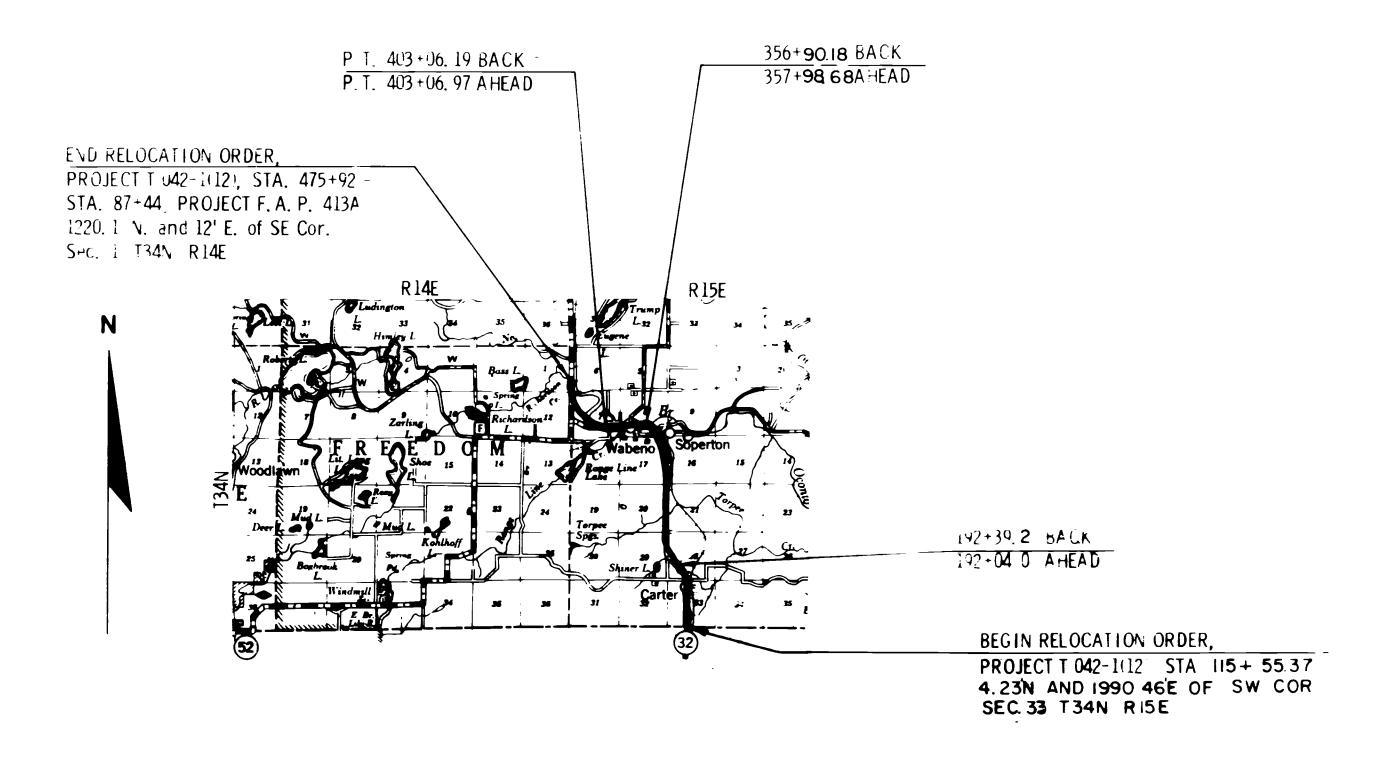
# DEPARTMENT OF TRANSPORTATION

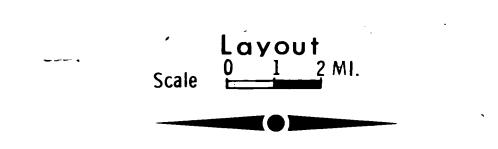
## DIVISION OF HIGHWAYS

SOUTH COUNTY LINE - C.T.H."T"

S.T.H. 32 FOREST COUNTY

1 JULI TIME + BULL V. MEEN	-EDERAL PROJECT DE 17.4
9131 1 21	T 042-1(12)





Total Net Length of Centerline = 6.811 Mi.

REVISION DATE

STATE OF WISCONSIN
DEPARTMENT OF TRANSPORTATION
DIVISION OF HIGHWAYS

7/9/68
11/20/68
3/4/69 NC.
7/7/69 N.C.
10/3/69 NC
2/2/73
3/14/35 N.C.
Date

Approved:

Date

Director, Bureau of Right of Way

U.S. DEPARTMENT OF TRANSPORTATION
FEDERAL HIGHWAY ADMINISTRATION
BUREAU- OF PUBLIC ROADS
REGION 4

Approved:

Date

Division Engineer

21. 1 42. 1 21. 12

113: -21 TO4d-1(12)

### STANDARD ABBREVIATIONS

. * *					
ABANDON .	ABND.	MAILING ADDRESS	#0000		
ABSTRACT	ABS.	MANHOLE			
ACCESS POINT	A. P.	MANUFACTURING	M.H.		
ACRES	AC.	MAXIMUM	MFG.	PARCEL SHEET	
ADDITION	ADD.	·	MAX.	NUMBER NUMBER	OW
AGRICULTURAL		MEASURED	(M)	NOMBER NOMBER	
AHEAD	AGRI.	MILE	MI.	1 4 14	LESTER FLEGAL
AND OTHERS	AH.	MILK ROOM	M.R.	_	EORGE LUTZEWITZ
	ET. AL.	MINIMUM	MIN.		
AND WIFE	ET. UX.	MONUMENT	MON.		IIKE A. SEEMAN
APARTMENT	APT.	MOTEL	MO.	4 4 14 A	NDY PETER SON
ASSUMED	(A)	MUNICIPAL	MCPL	5 4 15 A	NTHONY PELKEY, ET.
AUXILIARY REFERENCE LINE	A. R	NORTHEAST	NE ,		
AVENUE	AVĒ.	NORTHWEST	NW <sup>d</sup>	6 4. 15 C	HARLES MCALLEN
BACK	BK.	NUMBER		7 4.15 A	NTHONY STAGE
BARN	В.	OUTLOT	NO.	_	ETER OPSAHL
BASE LINE	D. R		0. L.		
BEARING LONG CHORD	<u>لا</u>	PARALLEL	PLL	1 1	ARL MATHIS
_	B.L.C.	PAVEMENT	PAV'T.	10 4 15 LE	ONA WADEL
BITUMINOUS	BIT.	PERMANENT	PERM.	114.15 CI	HARLES KADOW
BLOCK	BLK.	POINT OF CURVATURE	P. C.		
BOULEVARD	BLVD.	POINT OF INTERSECTION	P. I.	1 1 - 7	RTHA VOELZ
BRICK	BRK.	POINT OF TANGENCY	Р. Т.	13 4.15 BC	DARD OF SCHOOL DI
BUILDINGS	BLDGS.	POINT OF COMPOUND CURVE	P. C. C.		OWN OF WABENO
CATCH BASIN	C. B.	POINT OF REVERSE CURVE		1 _ 1 1	
CEMETERY	CEM.	POINT ON CURVE	P.R.C.		BERT SCHINGECK
CENTERLINE	oen. ∤		P. O. C.	15 4.15 LI	LLIAN DAILEY
CENTRAL ANGLE	¥.	PRIVATE DRIVE	P. D.		NE DAILY HAMMES
CHANNEL	Δ. <b>2.1</b>	PROJECT	PROJ.		
-	CH.	PROPERTY LINE ,	P. L.		BIN OIL COMPANY
CHANNEL CHANGE	CH. CH.	QUIT CLAIM DEED	Q. C. D.	18 4. 16 GE	RALD MATTSON
CHICKEN HOUSE	C. H.	RADIUS	R	19	MA MILLER "ESTATE
COMMERCIAL	COMM.	RAILROAD	RR.	1	MED CATALO CO MIL
COMPANY	COM.	RAILWAY	RY.	20 4.10,4.19,4.20 UN	ITED STATES OF AMI
COMPUTED	(C)	REFERENCE LINE	R. R.	21 4.7 - 4.9 UN	ITED STATES OF AMI
CONCRETE	CONC.	RELOCATED		1 1	DIAN LAND)
CONSTRUCTION	CONST.		REL.		
CORN CRIB		REQUIRED	REQ'D.	1 [	ANLEY KULCZYSKI
CORNER	C. C.	RESIDENTIAL	R <b>E</b> S.	23 4.5 NO	RTHWOODS BIBLE FE
	COR.	RESTAURANT	REST.	24 4.5 AR	THUR MAYER
CORPORATION	CORP.	RIGHT	RT.		* *** * =
CORRUGATED	CORR.	RIGHT OF WAY	R <b>/W</b>	25 4.5 AR	THUR O. WEIBERG
COUNTY	CO.	ROAD	RD.		
COUNTY TRUNK HIGHWAY	C. T. H.	ROADWAY	RDWY.	27 <b>4.5</b> JQI	IN G. DeMOULIN
CREEK	CR.	SANITARY	SAN.		**
CULVERT	CULV.	SCALED		28   4,5   HAI	RVEY TUCKER
DEED	(D)	SCHOOL	(S)		'
DEGREE OF CURVE			SCH.		***************************************
DISPOSAL	D	SECTION	SEC.		
	DISP.	SERVICE STATION .	S.S.		,
DISTRICT	DIST.	SEPTIC TANK	SEP.	32 <b>4.</b> 5 THE	ODORE S. MORSTAD
DRIVE	DR.	SIDEWALK	SWK.		RTLE KOCH
DRIVEWAY	DWY.	SHED	S.		* **
ESTATE	EST.	SOUTHEAST	SE .	1	RL OEHLER
EXISTING	EX.	SOUTHWEST	SW	36 45846 RIC	HARD H. ESTREEN
EXTERNAL DISTANCE	F	SPECIAL CROSSING		1.	/
FACTORY	FACT.	SPECIAL DRIVE	S.C.		CC
FEDERAL AID PROJECT			S.D.	· .	CC
FIELD ENTRANCE	F. A. P.	SQUARE	SQ.	STATE LINE	
FIRE HYDRANT	F. E.	STANDARD	STD.	STATE LINE	
	F. H.	STATE TRUNK HIGHWAY	S.T.H.	COUNTY LINE	<del></del>
FOOT (FEET)	FT.	STATION	STA.		
FOUNDATION	, FDN.	STORY	STY	TOWNSHIP AND RANGE LIN	ES
FRAME	FR.	STREET	ST.	SECTION LINE	
GARAGE	G.	SUBDIVISION	SUBD.	JEGITON LINE	
GOVERNMENT	GOV'T.	SURVEY	(S)	QUARTER LINE	
GREEN HOUSE	G. H.	TANGENT		H <sub>a</sub> .	- <del></del>
HIGHWAY	HWY.	TANGENT LENGTH OF CURVE	TAN.	SIXTEENTH LINE	
HOTEL	HO.		[	NEW CENTERLINE	
HOUSE		TAPER	TAP.	MEN CENTEREINE	
HOUSE TRAILER	Н.	TAVERN	TAV.	' NEW R/W LINE	
	H.T.	TEMPORARY	TEMP.	, 	
INCHES	IN.	TRANSIT LINE	Ĭ,	OLD R/W LINE	
INCORPORATED	INC.	TRANSMISSION TOWER	Т. Т.	PROPERTY LINE	P. L. +00.0
INCLUSIVE	INCL	UNITED STATES COAST & GEODETIC SURVEY	U. S. C. & G. S.		
INTERSECTION ANGLE	1	UNITED STATES GEOLOGICAL SURVEY	U. S. G. S.	CORPORATE LIMITS	ZZZ NAME ZZZ
INTERSTATE HIGHWAY	I. H.	UNITED STATE HIGHWAY		<i>(</i>	slope intercep
IRON PIN	I. P.	VENDEE	U.S. Highway	SLOPE INTERCEPTS	
ISLAND	IS.	VENDOR	VDE.	LOT, TIE AND OTHER MINOR	<i>;</i>
LEFT	LT.		VDR.	DASHED LINES	
LENGTH OF CURVE	, <u>.</u>	VITRIFIED	VIT.		- IL
LESSEE	L ICT	WAREHOUSE	WH.	UNDERGROUND FACILITY	/ /Name out T
LESSOR	LSE.	WATER TOWER	W.T. 🖟	(POWER, TELEPHONE,	Name or Type;
	LSR.	WELL	<b>W.</b> i	TELEGRAPH, GAS, ETC.	
LIMITED HIGHWAY EASEMENT	L. H. E.	WINDMILL	WM.		; ;
MACHINERY SHED	M.S.	WOOD	WD.	NO-ACCESS	H
MAGNETIC	MAG.			I I MITED LI CHIMAN FACTOR	
	<u> </u>			LLMITED HIGHWAY EASEMEN	II LE

## SCHEDULE OF LANDS AND INTERESTS REQUIRED

PARCEL NUMBER	NUMBER OWNER INTEREST REQUIRED		ACRES	OPERATION PROJECT I.I	
1	4 14	LESTER FLEGAL	FEE	0, 39	9131-1-21
2	4 14	GEORGE LUTZEWITZ	FEE	0 16	9131-1-21
3	4 14	MIKE A. SEEMAN	FEE	0 35	9131-1-21
4	4 14	ANDY PETER SON	FEE	0, 40	9131-1-21
5	4 15	ANTHONY PELKEY, ET. AL	FEE	0, 09	9131-1-21
6	4. 15	CHARLES MCALLEN .	FEE	0 28	9131-1-21
	4, 15	ANTHONY STAGE	FEE	0 58	9131-1-21
8	4. 15	PETER OPSAHL	FEE	0.34	9131-1-21
9	4 15	CARL MATHIS	FEE	0. 35	9131-1-21
10	4. 15	LEONA WADEL	FEE	0.70	9131-1-21
11	4. 15	CHARLES KADOW	FEE	0, 75	
12	4. 15	BERTHA VOELZ	FEE	0. 33	9131-1-21
13	4. 15	BOARD OF SCHOOL DIRECTORS OF THE	· · · · · · · · · ·	0.17	9131-1-21
<del>-</del>		TOWN OF WABENO	FEE	0. 17	0121 1 21
14	4, 15	ALBERT SCHINGECK	FEE		9131-1-21
15	4. 15	LILLIAN DAILEY	FEE	0. 35	9131-1-21
l6 °	4, 15	JANE DAILY HAMMES	FEE	0. 52	9131-1-21
17	4. 15	CABIN OIL COMPANY	FEE	0. 17	9131-1-21
18	4. 16	GERALD MATTSON	FEE	0 12	9131-1-21
19	4. 18	EMMA MILLER "ESTATE"		0 06	9131-1-21
20	4.3,4.4,4.8,4.9	UNITED STATES OF AMERICA (U. S. F. S. )	FEE HIGHWAY EASEMENT & USE	4.74	9131-1-21
21	4.7 - 4.9	UNITED STATES OF AMERICA	PERMIT	71.24	9131-1-21
		(INDIAN LAND)	HICUMAY PAGENCIES	00.14	
22	4.4	STANLEY KULCZYSKI	HIGHWAY EASEMENT & L.H.E.	23 14	9131-1-21
23		NORTHWOODS BIBLE FELLOWSHIP	FEE	0. 24	9131-1-21
24		ARTHUR MAYER	FEE	0.09	9131-1-21
25		ARTHUR O. WEIBERG	FEE & L H, E,	0.09	9131-1-21
		WITTION OF METBEKR	L L. H. E.	-	9131-1-21
27	4.5	JOHN G. DeMOULIN		· •	
28	i	HARVEY TUCKER	LH.E.	- •	9131-1-21
	-	, , , , , , , , , , , , , , , , , , , ,	L, H, E,	~	9131-1-21
Ī				-	
		· · · · · · · · · · · · · · · · · · ·		į	
32	4.5	THEODORE S. MORSTAD	1 11 5	<u></u>	
34	<i>'</i> I	MYRTLE KOCH	L H. E.	_	9131-1-21
35	†	CARL OEHLER	FEE	0. 01	9131-1-21
	. 1	RICHARD H. ESTREEN	FEE .	0. 50	9131-1-21
<del></del>		, COUNTY IS COUNTY	FEE	12. 41	9131-1-21

NUMBER	SHEET NUMBER	OWNER	INTEREST REQUIRED	ACRES	OPERATI PROJECT
37	4.7	CHESTER MIELKE	FEE	0, 03	9131-1
38	4.11	WAGNER BROTHERS	FEE & L H E	2 77	9131-1
39_	4 11	WILLIAM PIONTEK	FEE		9131-1
40	4 11	DALE ADAMS	FEE	<b>6.67</b> 6.58	9131-1
41	4. 12	MARTIN LOUIS KAKER	FEE	7 32	9131-1-
42	4, 13	HARVEY A. HAFEMAN	FEE	0. 14	9131-1-
43	4. 13	ALLEN HOULE	FEE	0. 14	9131-1-
44	4.14	ALONZO J. VANDERHYDEN	FEE	0.05	1
45	4. 14	FLOYD GLASL	FEE	_	9131-1-
46	4 14	H. E. McGRAW	FEE	0 11 0 53	9131-1-
47	4. 14	DAVID SHAFFER	FEE		9131-1-
4.			, LL	0 39	9131-1-
		e e e e e e e e e e e e e e e e e e e			
		<del></del>			
52	4. 16	ERVIN WOLFGRAM	ררר		
53	4. 16 <b>a</b> 4. 18		FEE	0. 02	9131-1-
54	4 16	ELIZABETH COLE	FEE & L, H, E,	0. 13	9131-1-
55	4. 16	ELIZABETH COLE	FEE	0. 03	9131-1-
56	4. 16	MABEL CHENEY	FEE	0. 05	9131-1-
57	4. 16	JOSEPH C CHENEY	FEE	0 01	9131-1-
58	4. 16	BEN G. CHENEY, ET. AL.	FEE	0 01	9131-1-
59	4.16	EDWARD KAGERBAUR	, FEE	0 09	9131-1-
60	4. 18	CLARENCE EOS. ET. AL.	FEE	0.02	9131-1-
61	4. 18	GEITER CONSTRUCTION COMPANY	FEE	. 0, 07	9131-1-2
62	4 18	P. J WINTER	FEE	0.07	9131-1-2
63	4. 20	JAMES MERSCHORF	FEE	0.04	9131-1-2
	. 20	JAMES MENSCHORF	FEE	0. 32	9131-1-2
	• •				•
66	4. 20	LAWRENCE C. WEBER	FEE	0 06	9131-1-2
67	4. 21	CHESTER J. IRISH	FEE	8. 01	
68	4. 21	CONNOR LUMBER LAND COMPANY	FEE	1 32	9131-1-2 9131-1-2
69	4, 21	HAROLD C. IRISH	FEE	1. 70	-
70	4. 16	WISCONSIN PUBLIC SERVICE CORPORATION		1.70	9131-1-2
71 4		CHICAGO NORTHWESTERN RAILWAY		-	9131-1-4
	8 4.21	COMPANY	WORK AGREEMENT		0101 1 4
72	.3 4.5 4.9   8 4.19	GENERAL TELEPHONE COMPANY	<b>†</b>		9131-1-4
73	i i	WALTER SHEPARD	RELEASE OF RIGHTS.	-	9131-1-4
74	†	WABENO-SOPERTON SPORTSMANS CLUB	Ţ.	-	9131-1-2
75	4.15	RAYMOND MC EWEN	L.H.E	-	9131-1-2]

#### CONVENTIONAL SIGNS

LIMITED HIGHWAY EASEMENT

CONV	ENTIONAL SIGNS		
	HIGHWAY HIGHWAY SEPARATION	CEMETERY	Cem.
s — - <u> </u>	HIGHWAY	FOUNDATION  GAS PUMP ISLAND	Fdn. Gas Pump
	RAIL LINE OVERPASS	BUILDING IRON PIN	type I.P.
	ALL OTHER BRIDGES	POWER POLE TELEPHONE POLE	
	STREAM OR RIVER	RAIL LINE	-
P. L. +00. 0	LAKE ' name	TRANSMISSION TOWER AND LINE	* ,* *
slope intercept	CATTLE PASS	UNDERGROUND CABLE MARKER	on Januarian
	& RELOCATED STREAM OR RIVER	WELL	<b>3</b>
14	TRAVELED WAY	STONE MONUMENT	$\boxtimes$
Name or' Type;	(Shown only in area of	SEPTIC TANK	.`
Transcor Type;	Frontage Roads, Interchanges or Dual Lanes)	WINDMILL	Ŷ

STATE OF WISCONSIN DEPARTMENT OF TRANSPORTATION DIVISION OF HIGHWAYS

MILES

REVISION

DATE

7/9/68

11/20/68

3/4/69

7/7/69

10/3/69 2/2/73

3/14/85 NC

LENGTH

### PLAT OF RIGHT OF WAY REQUIRED

PROJECT T 042-1(12)/9131-1-21 SOUTH COUNTY LINE - C. TH. "T" S. T. H. 32

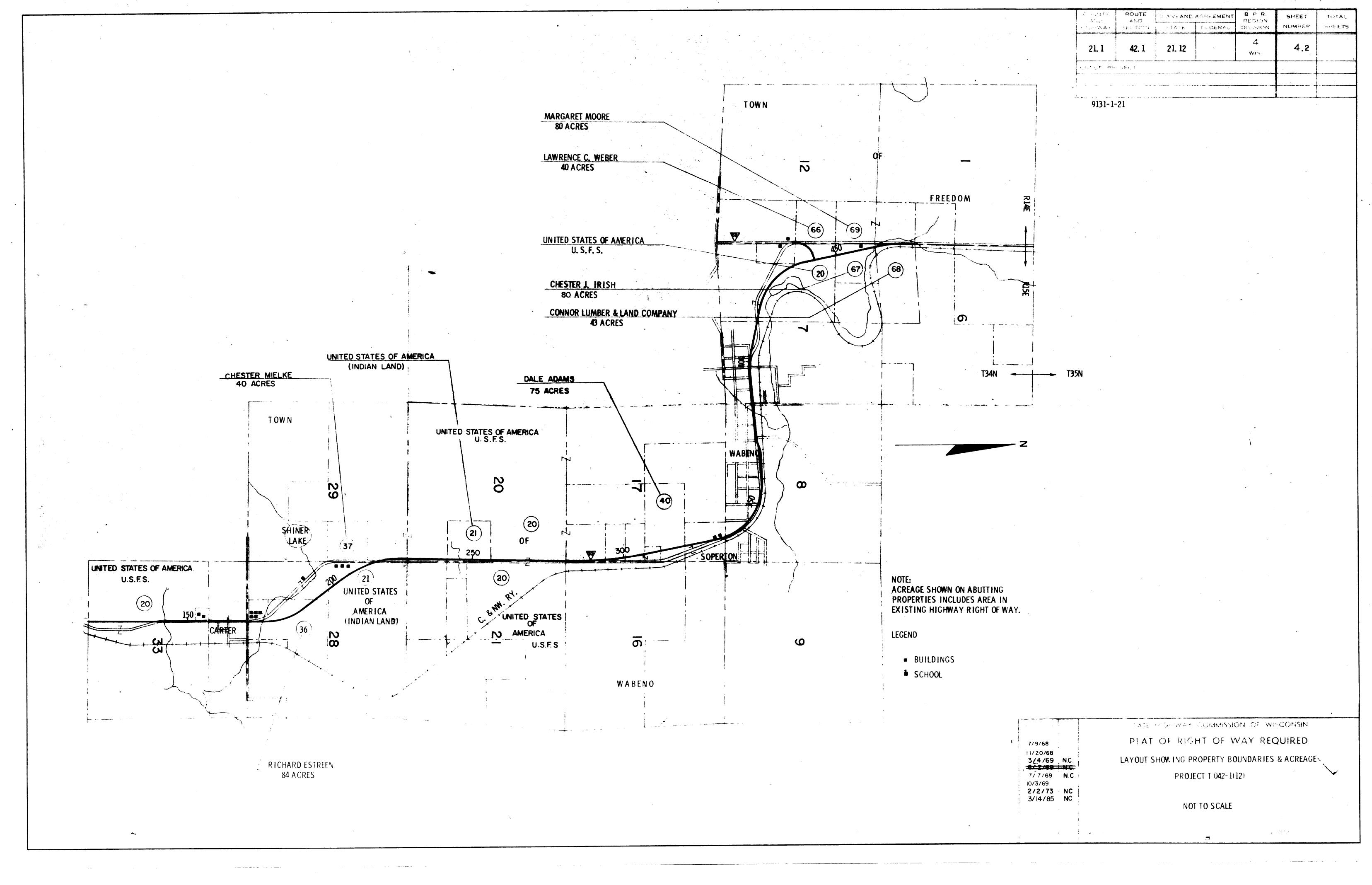
FOREST COUNTY

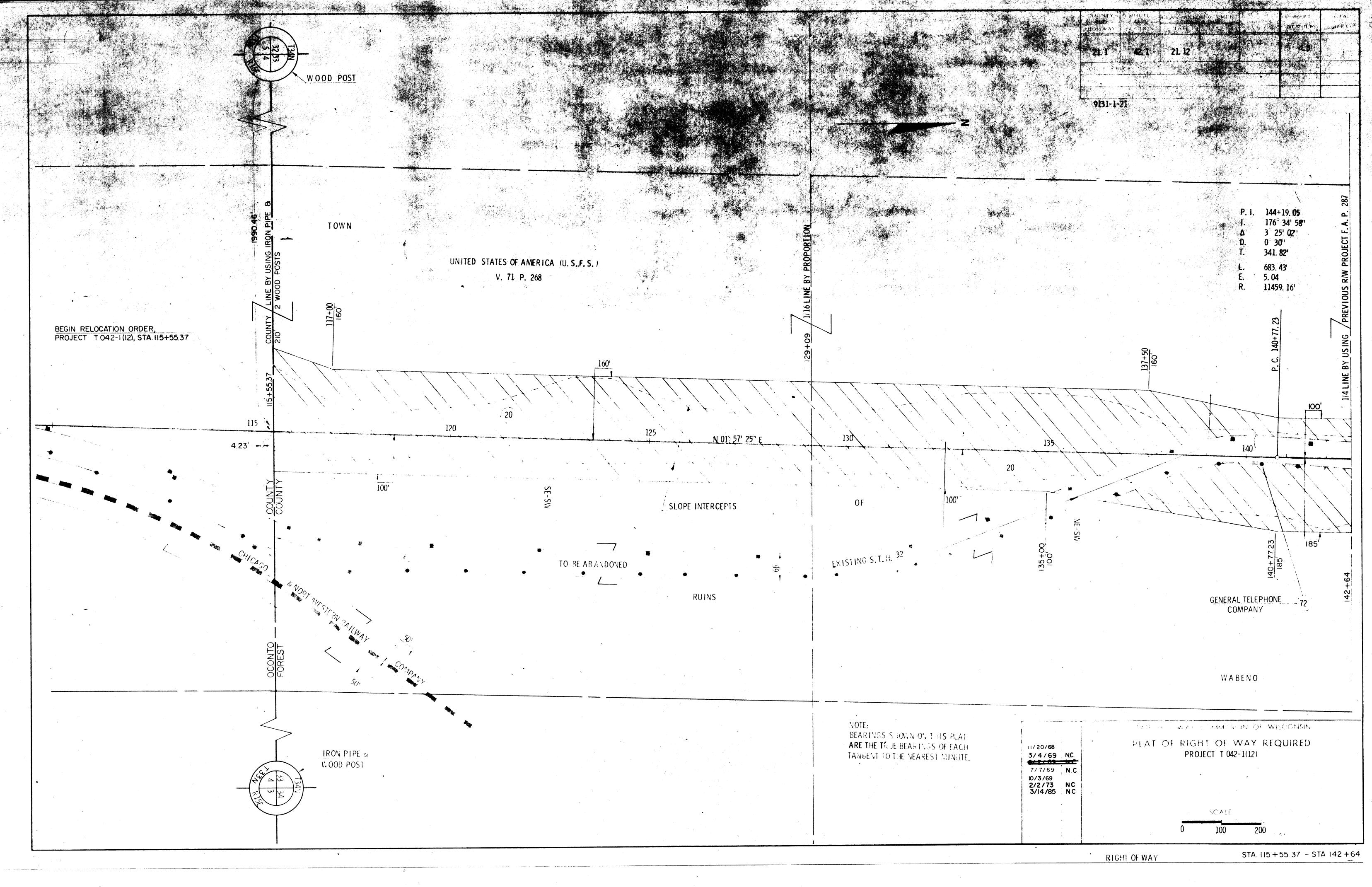
DATED\_\_\_

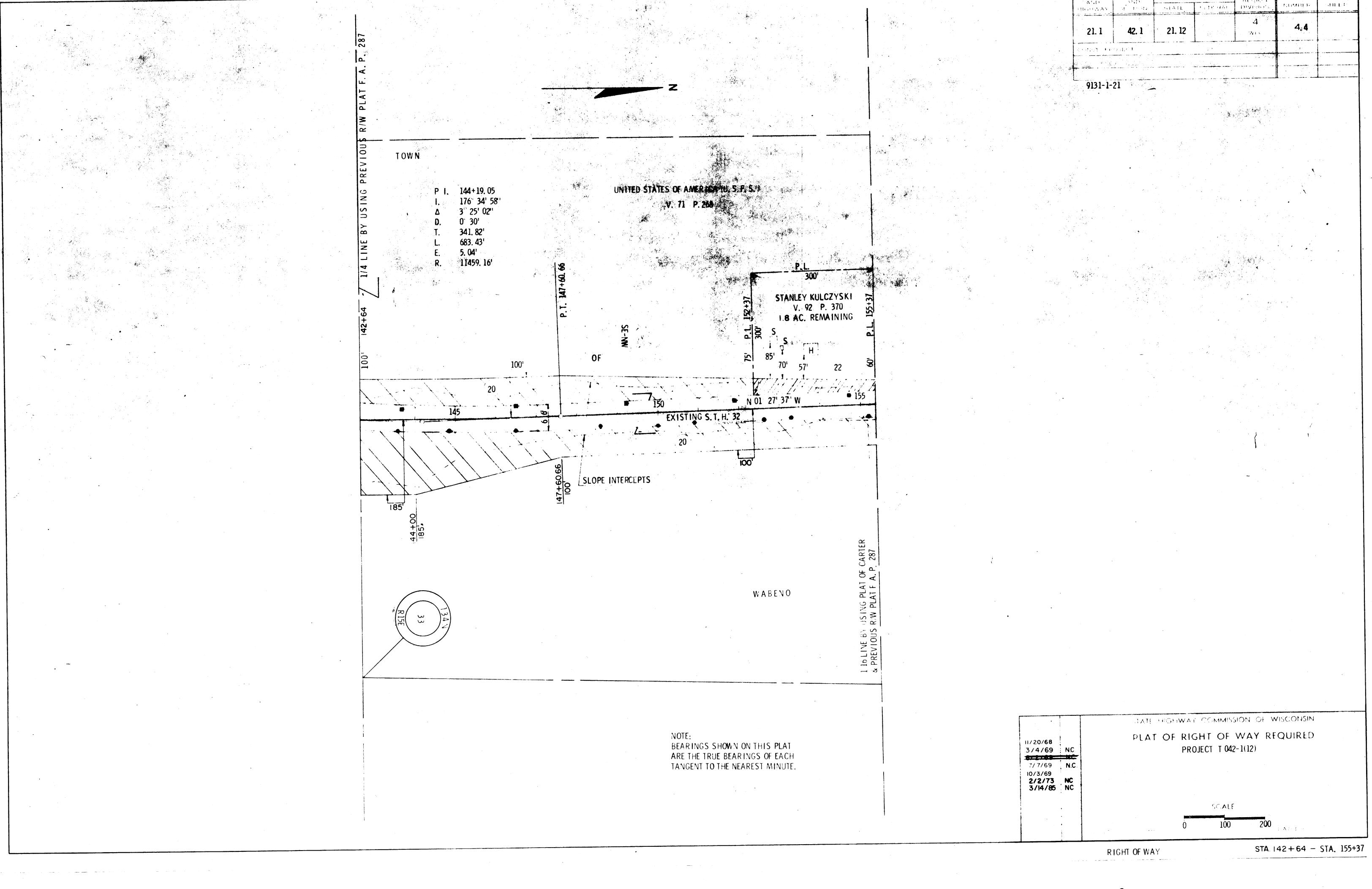
4. 1

SCALE

F--==

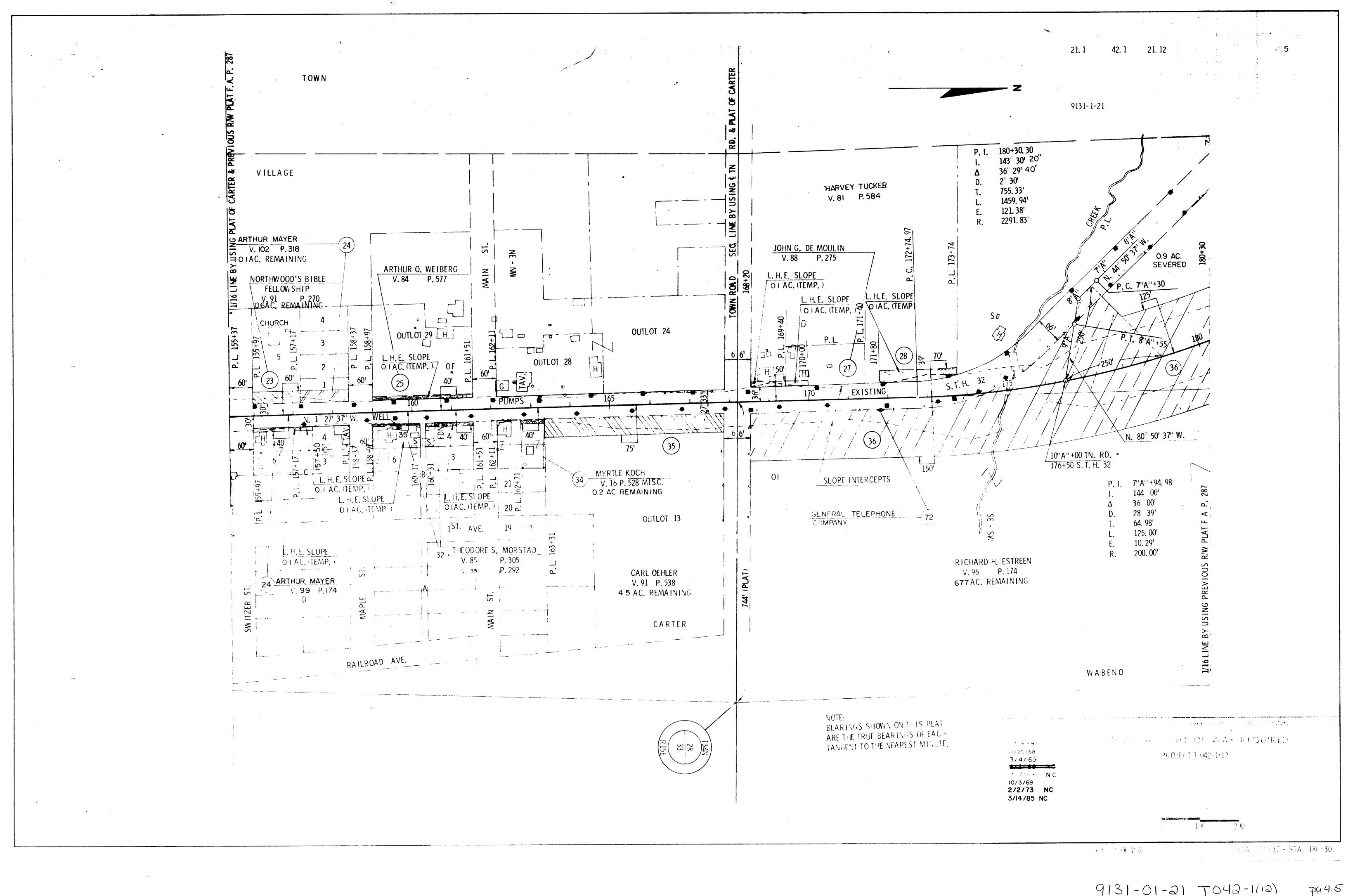






9131-01-21 7042-1(12)

Pg 4.



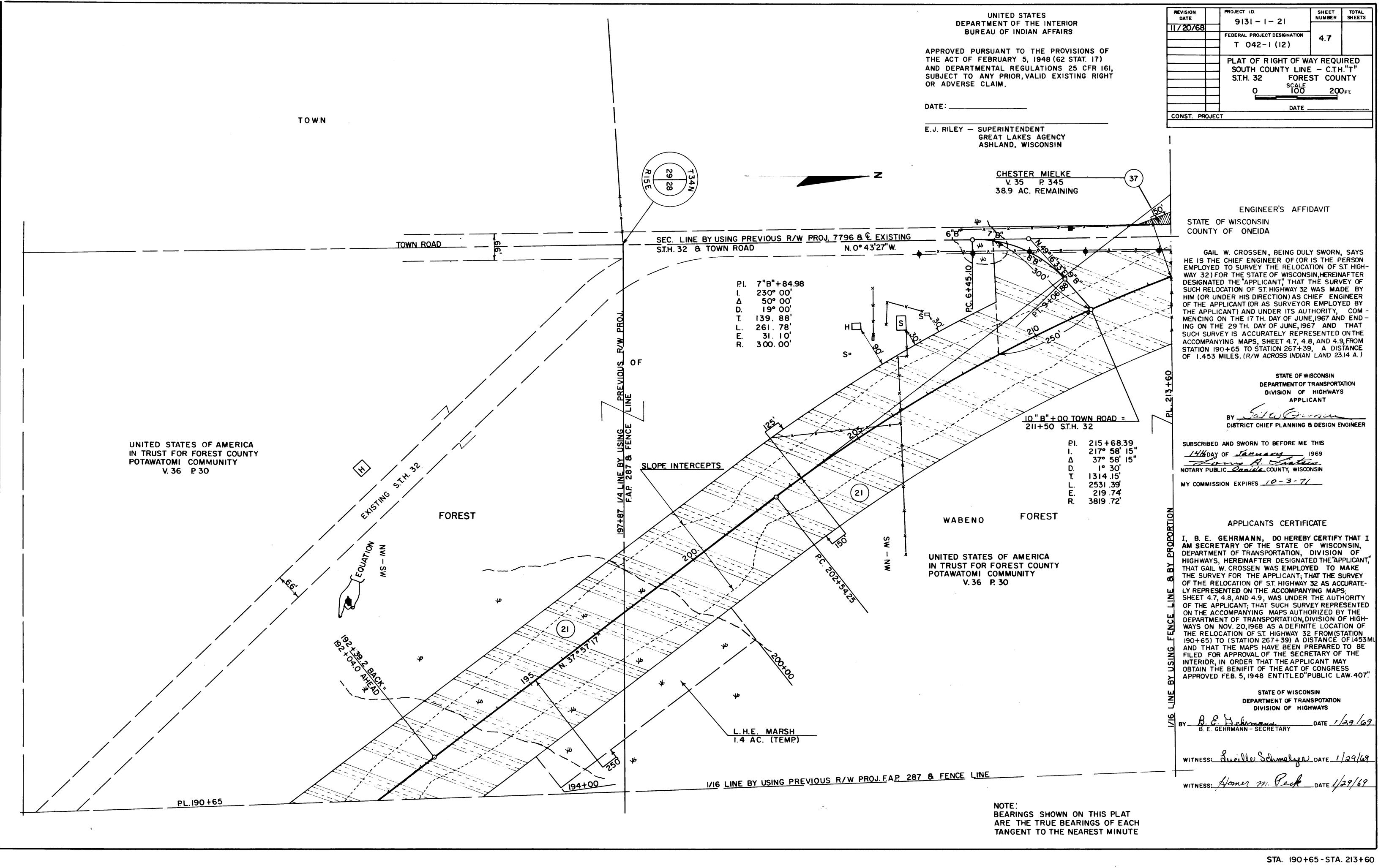
21. 1 42. 1 21. 12 4. 6

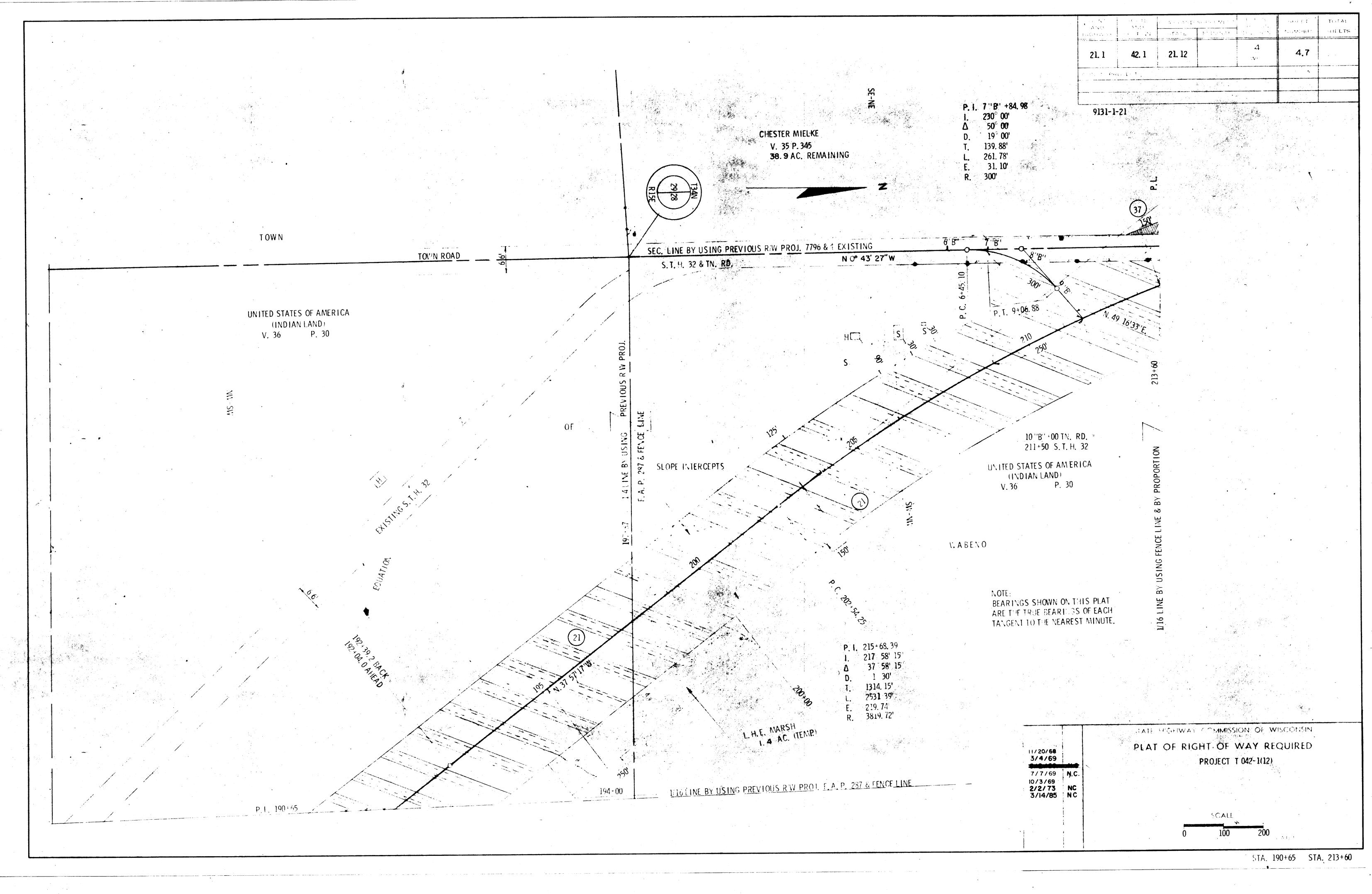
PREVIOUS R/W PLAT F. A. P. 287 121. 38' 2291. 83' SLOPE INTERCEPTS RICHARD H. ESTREEN
V. 96 P. 174
67.7 AC REMAINING WABENO NOTE:
BEARINGS SHOWN ON THIS PLAT
ARE THE TRUE BEARINGS OF EACH
TANGENT TO THE NEAREST MINUTE.

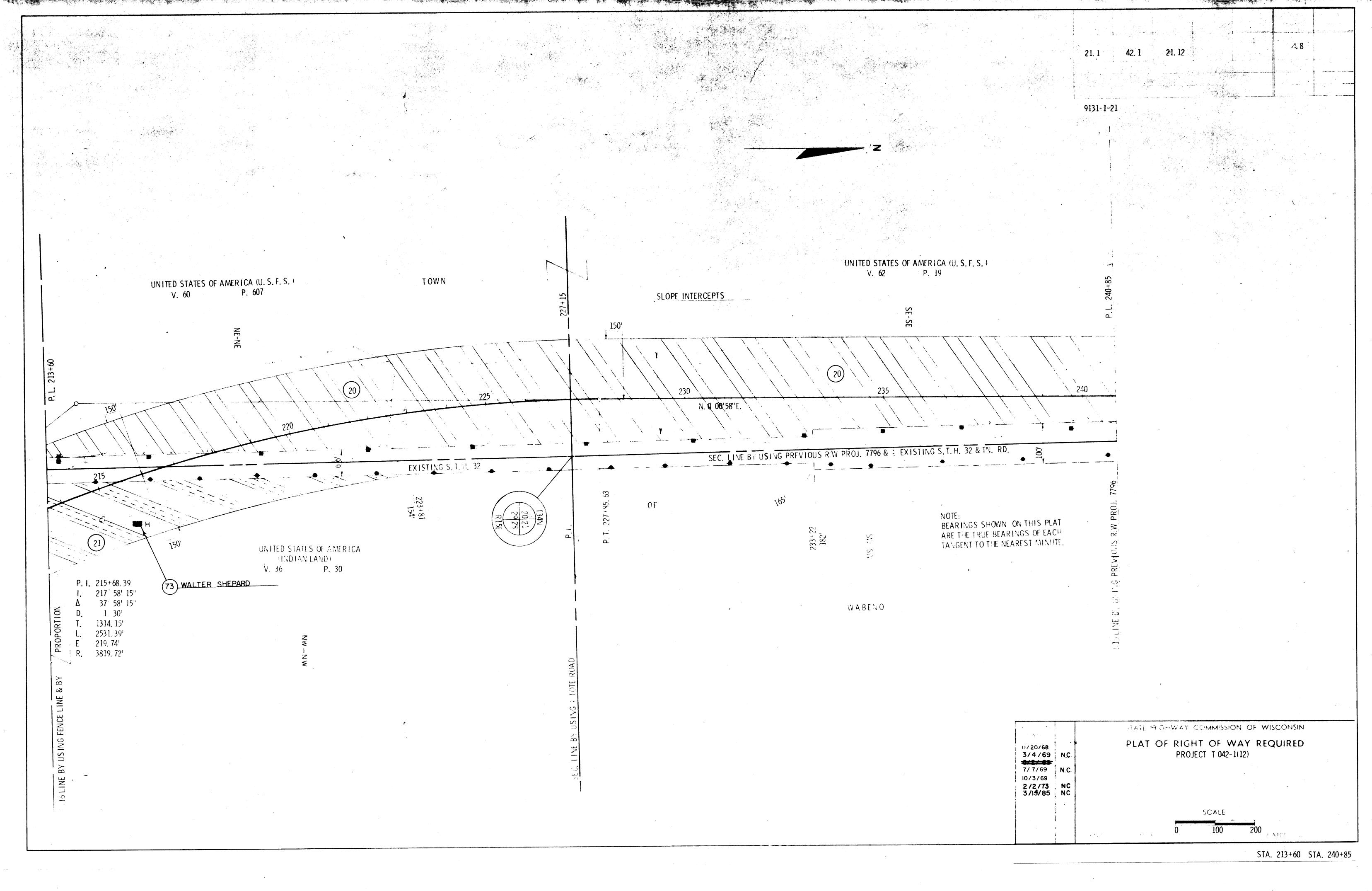
7/9/68
11/20/68
11/20/68
11/20/69
2/2/33
N.C.
10/3/69
2/2/73
NC
3/14/85
NC

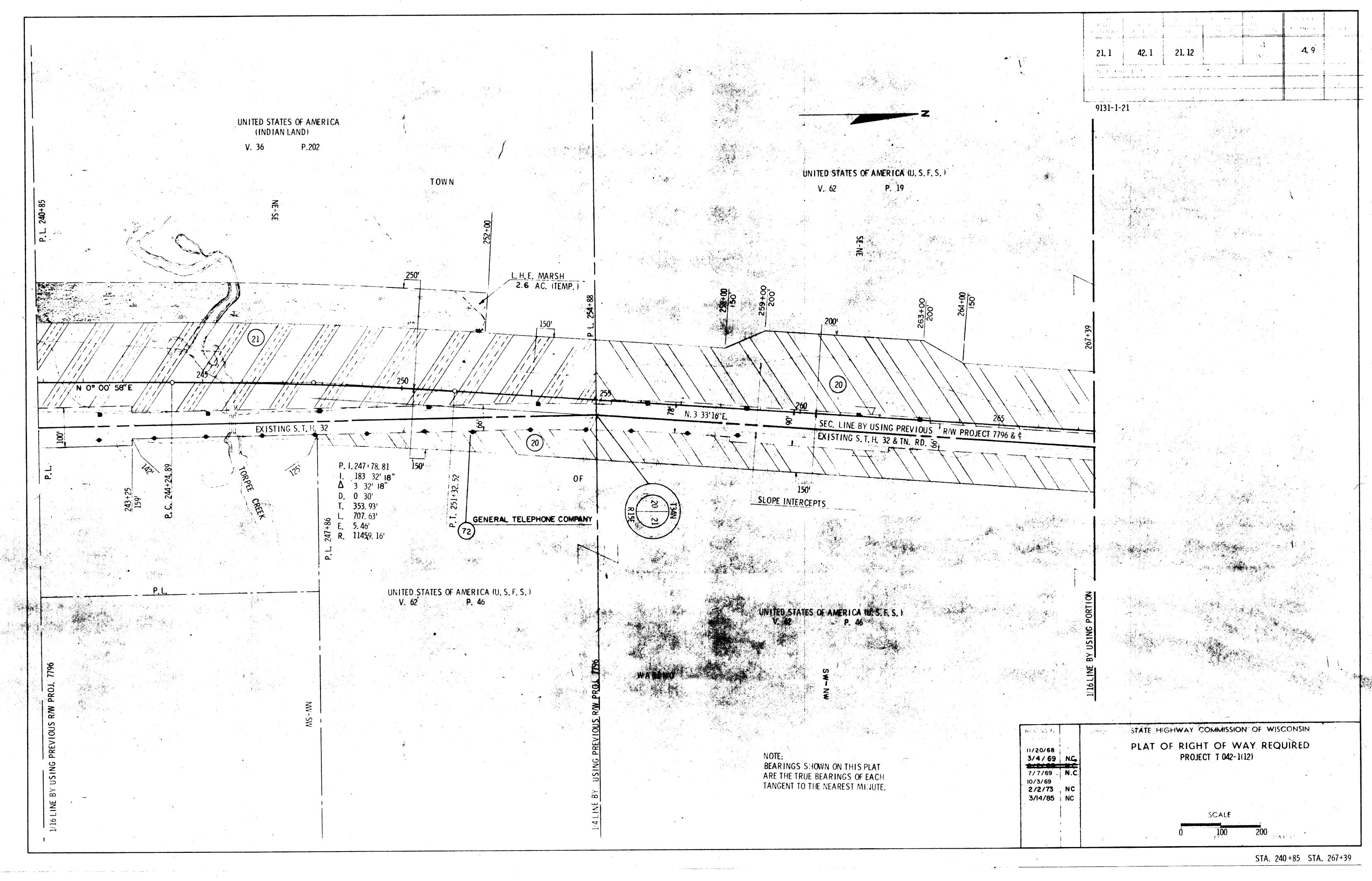
RIGHT OF WAY

STA. 180+30 - STA. 190+65

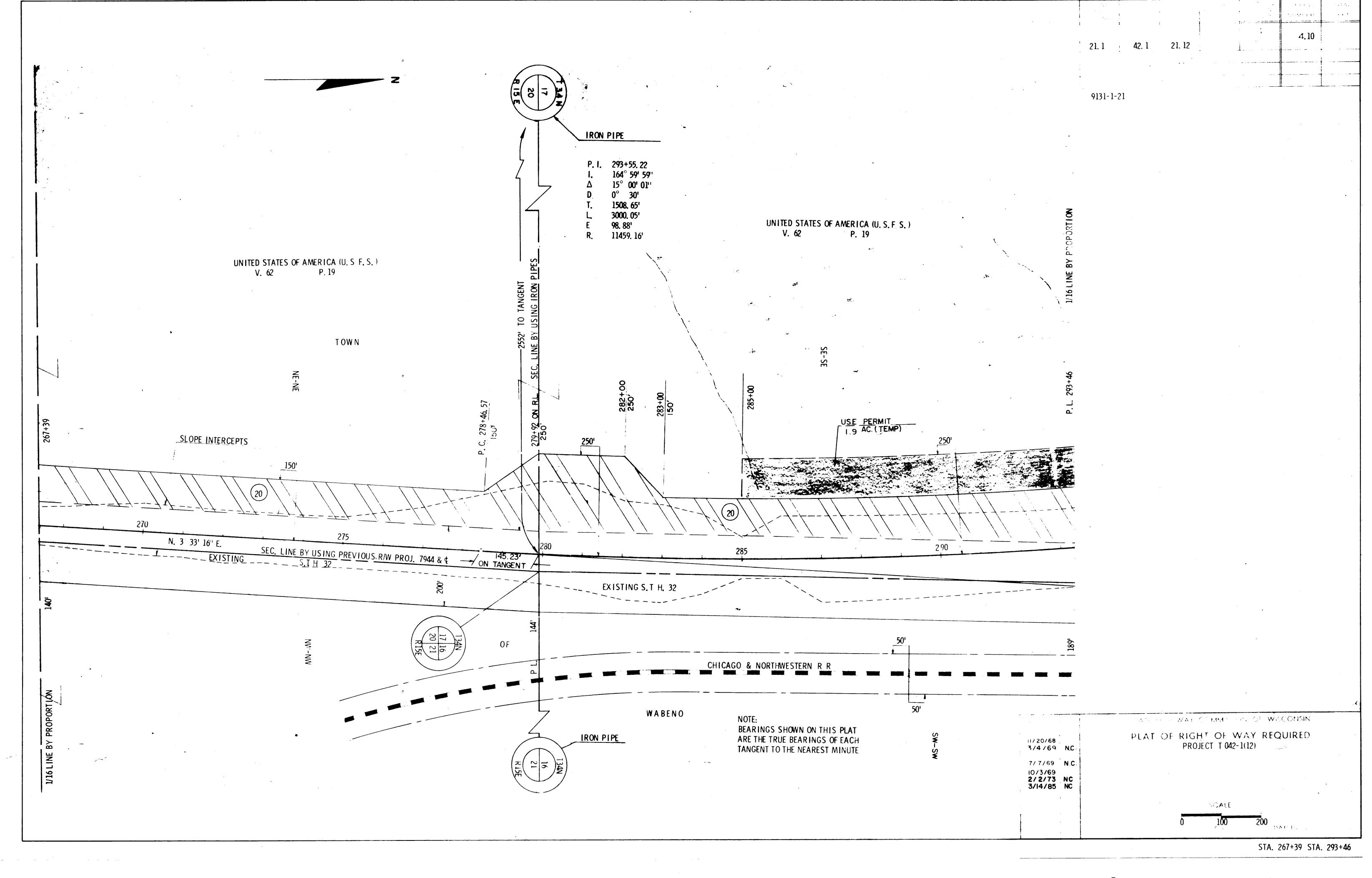


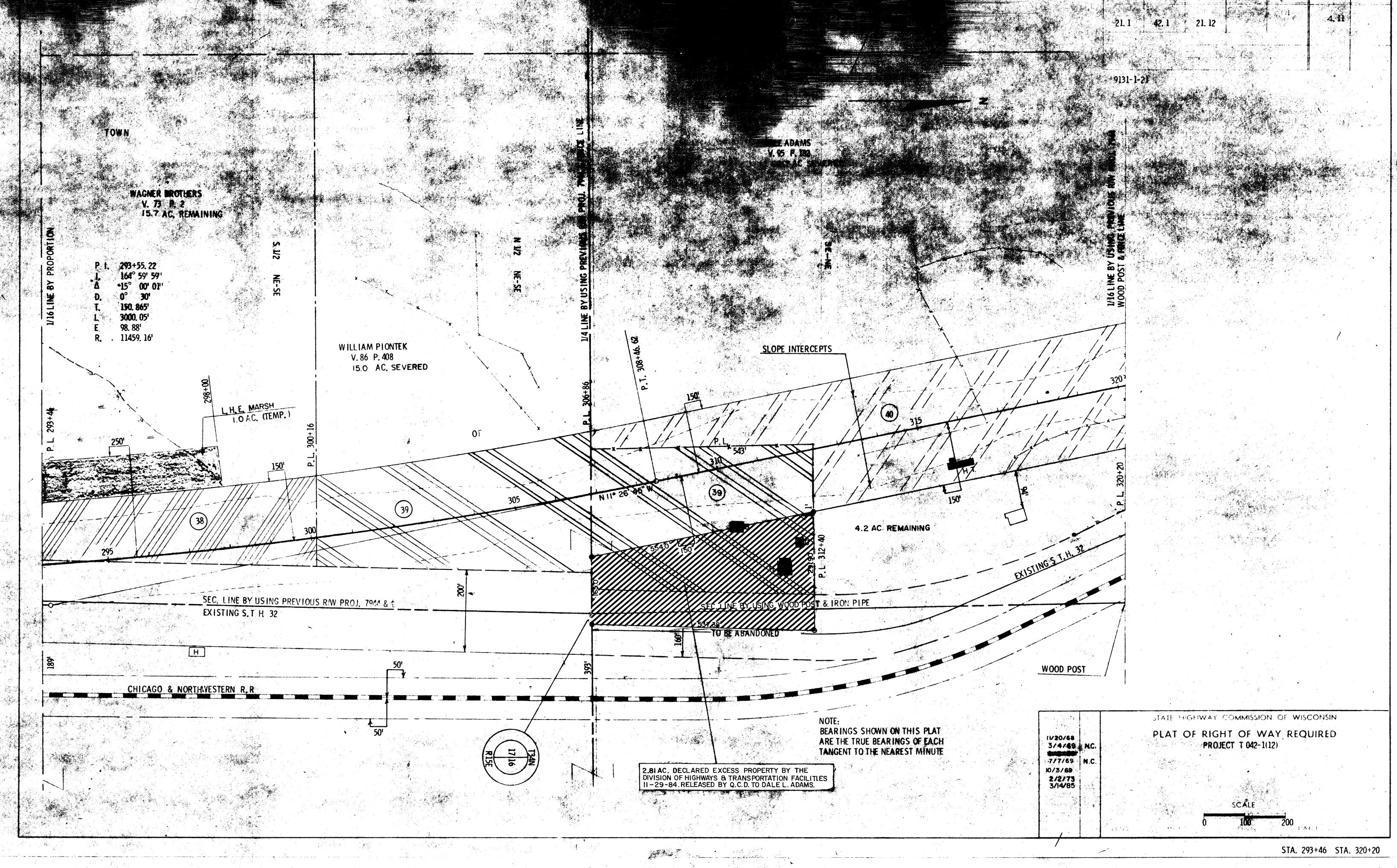


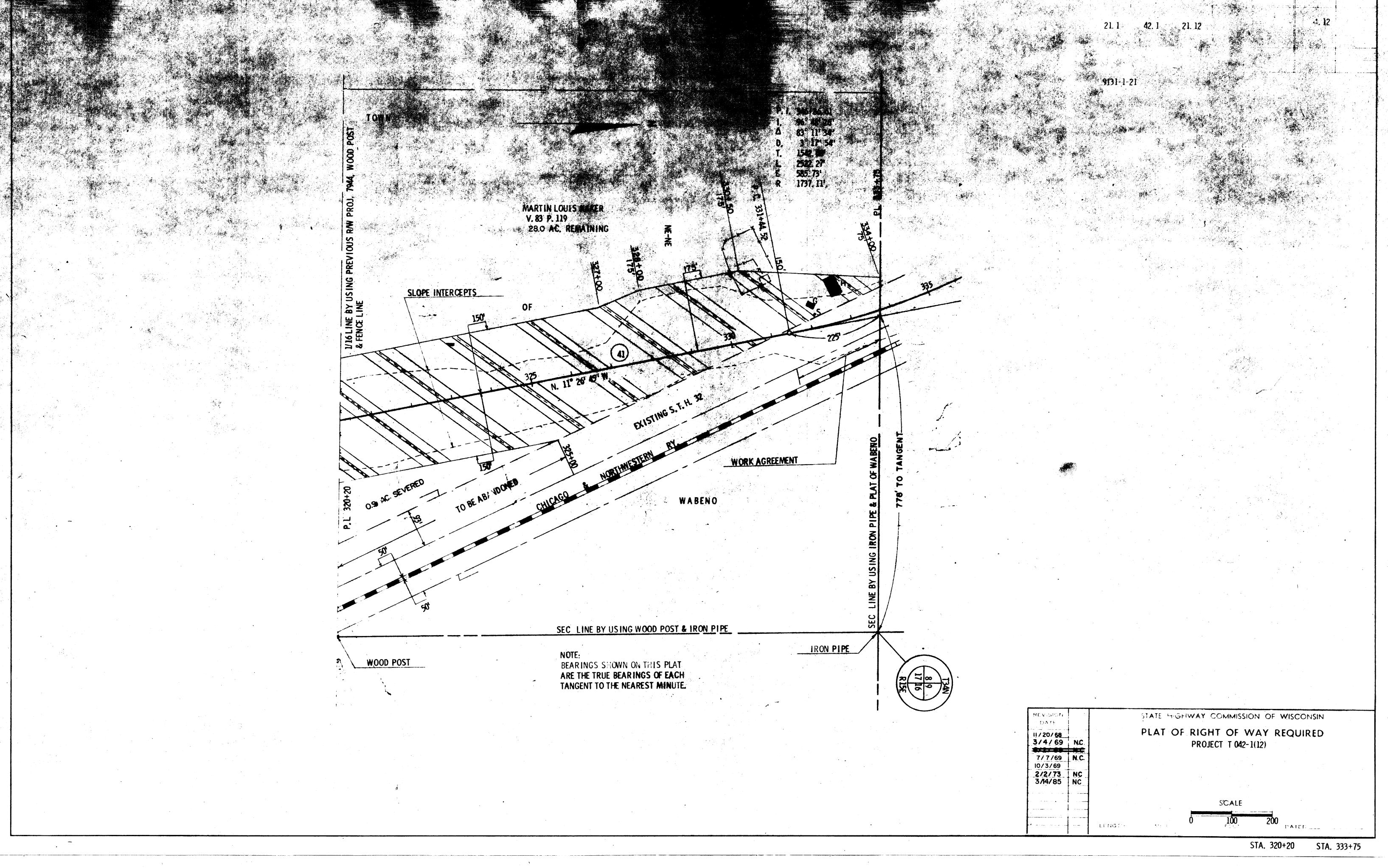


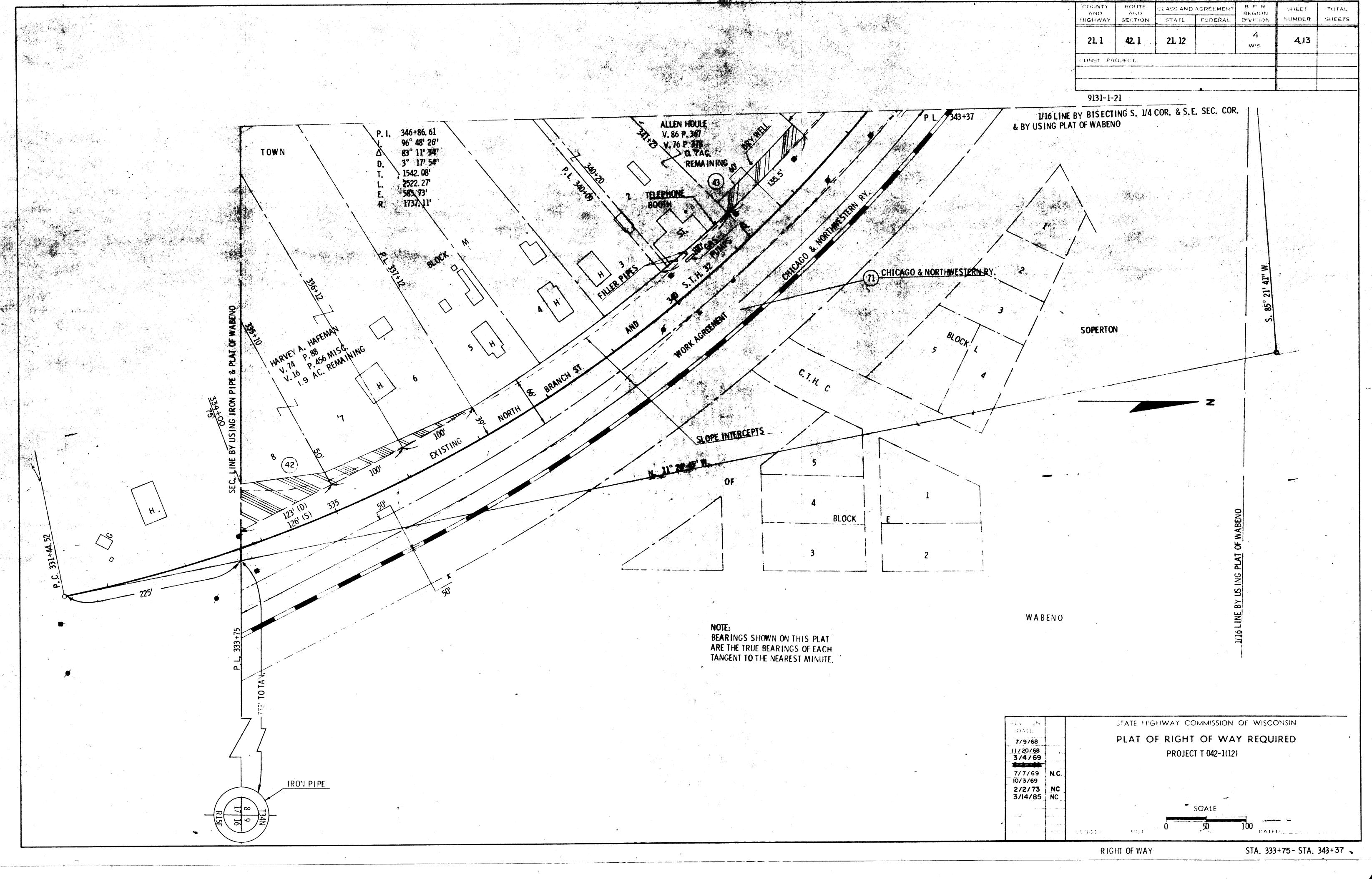


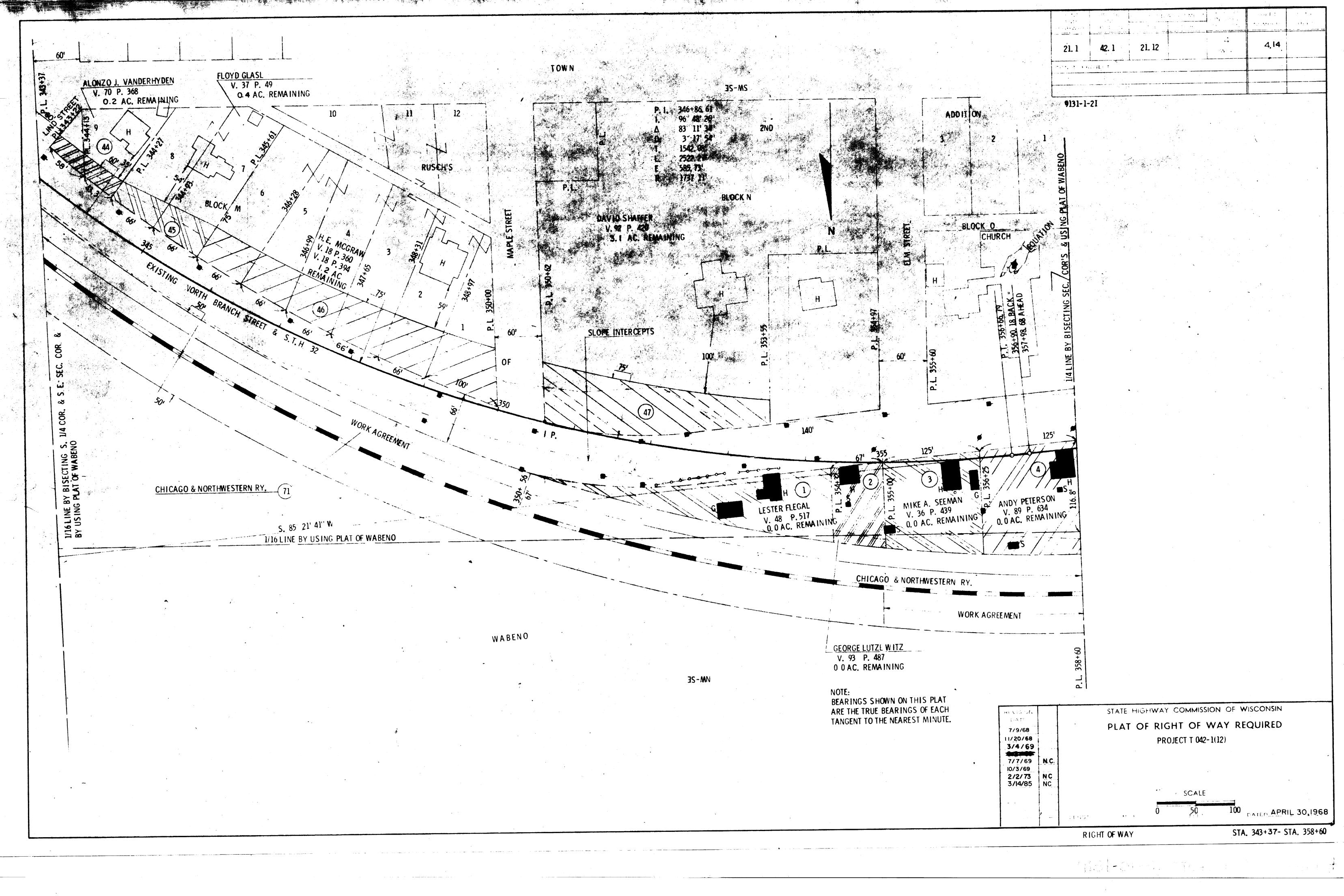
P8 4.9

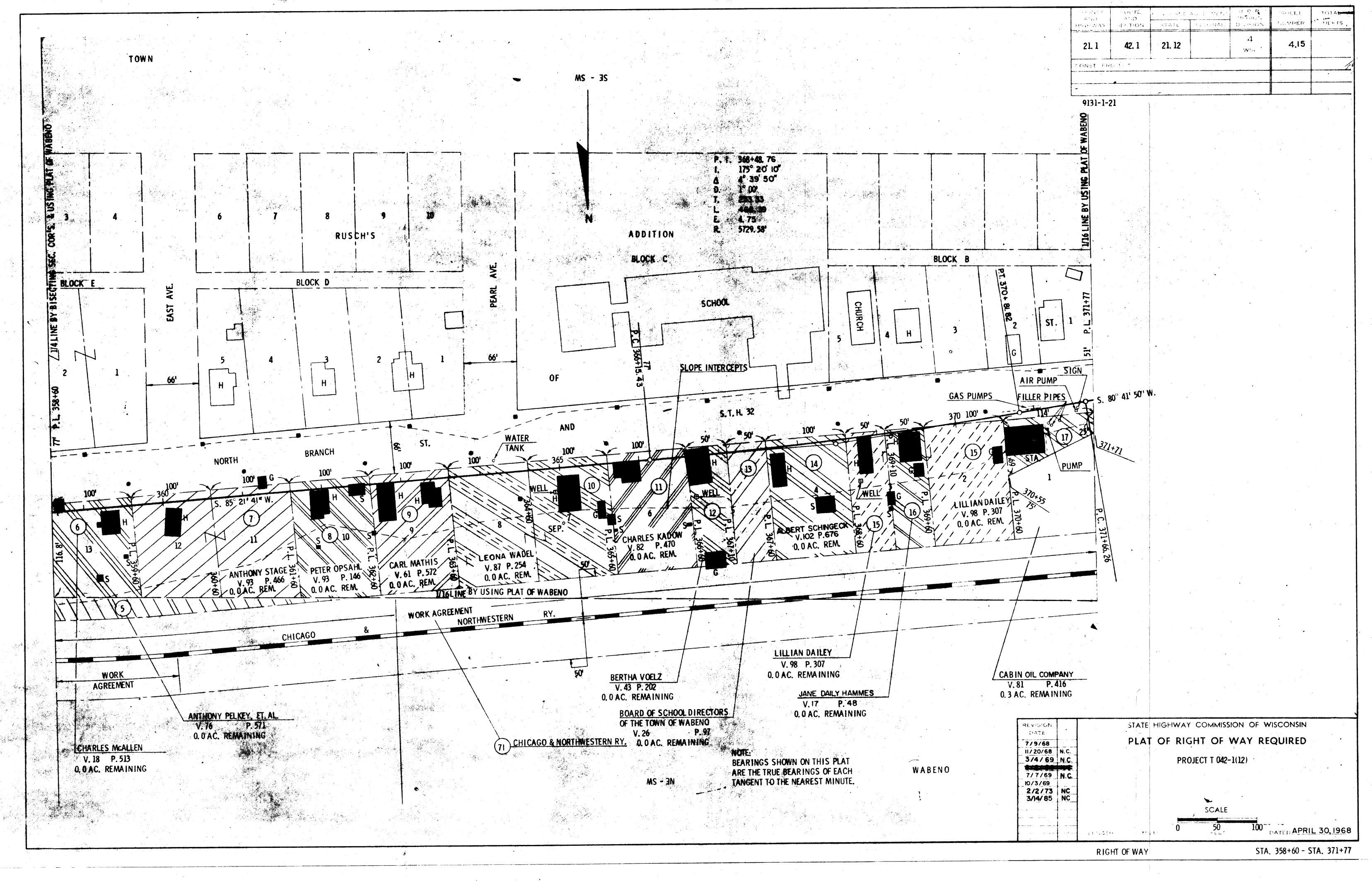


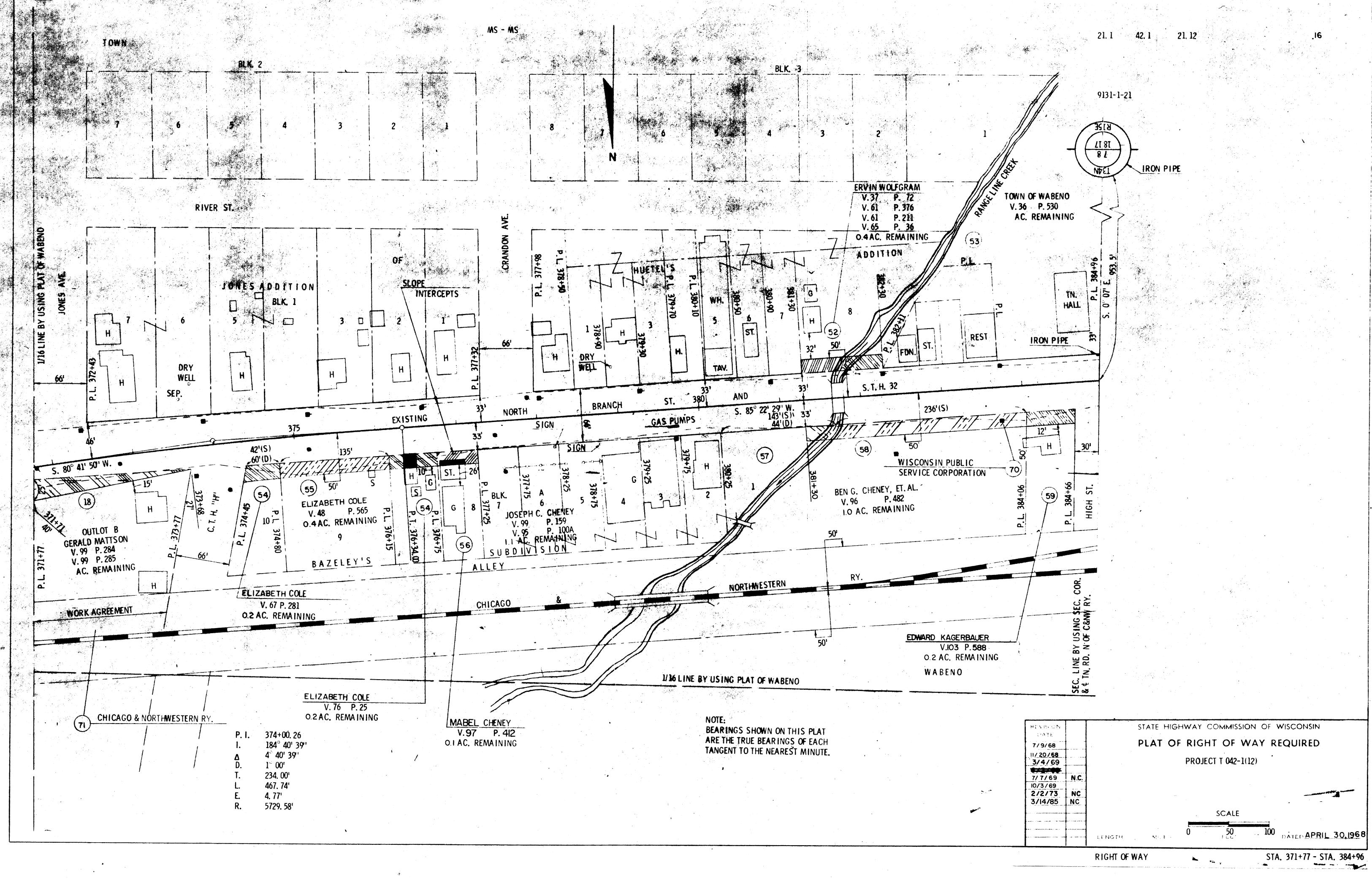






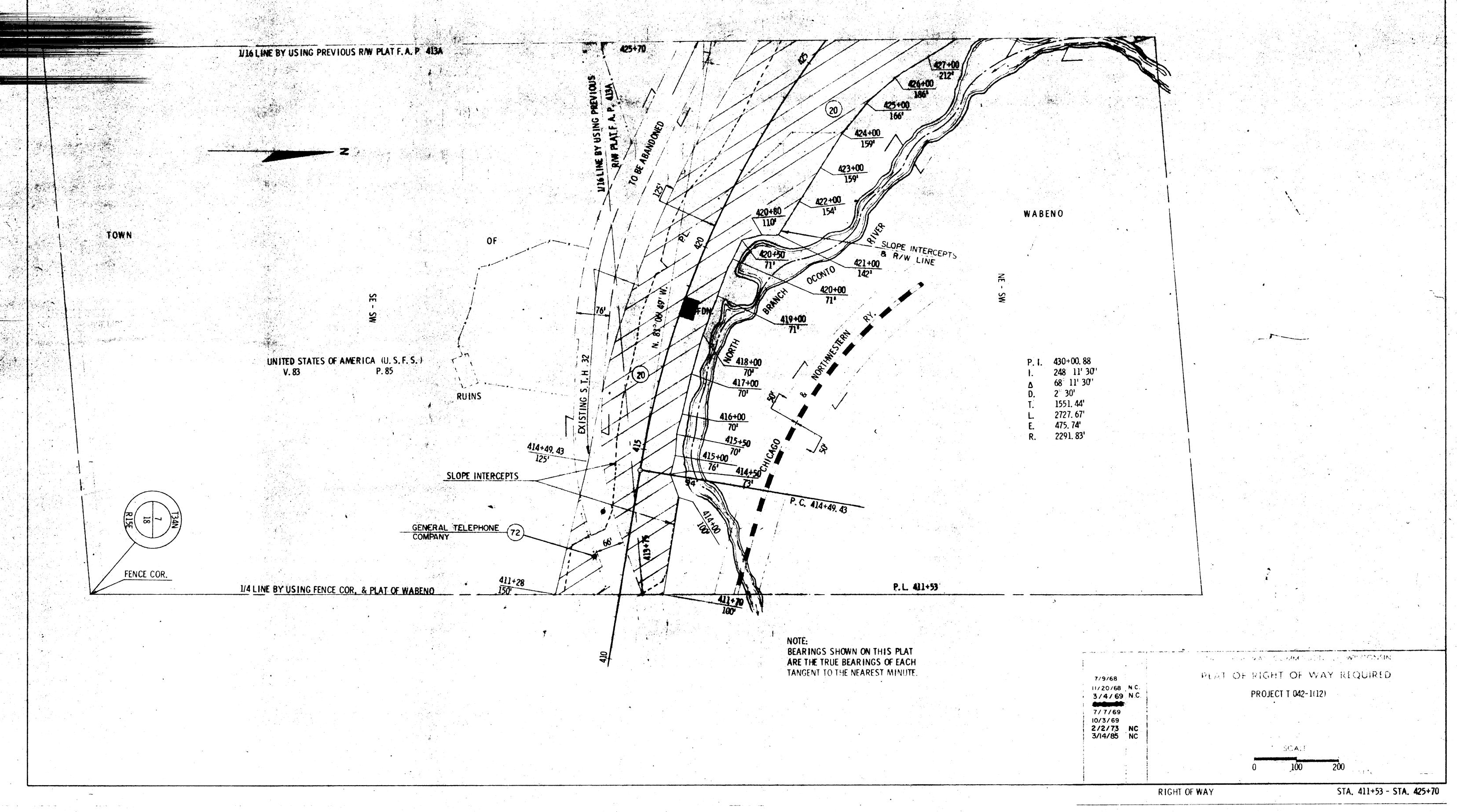


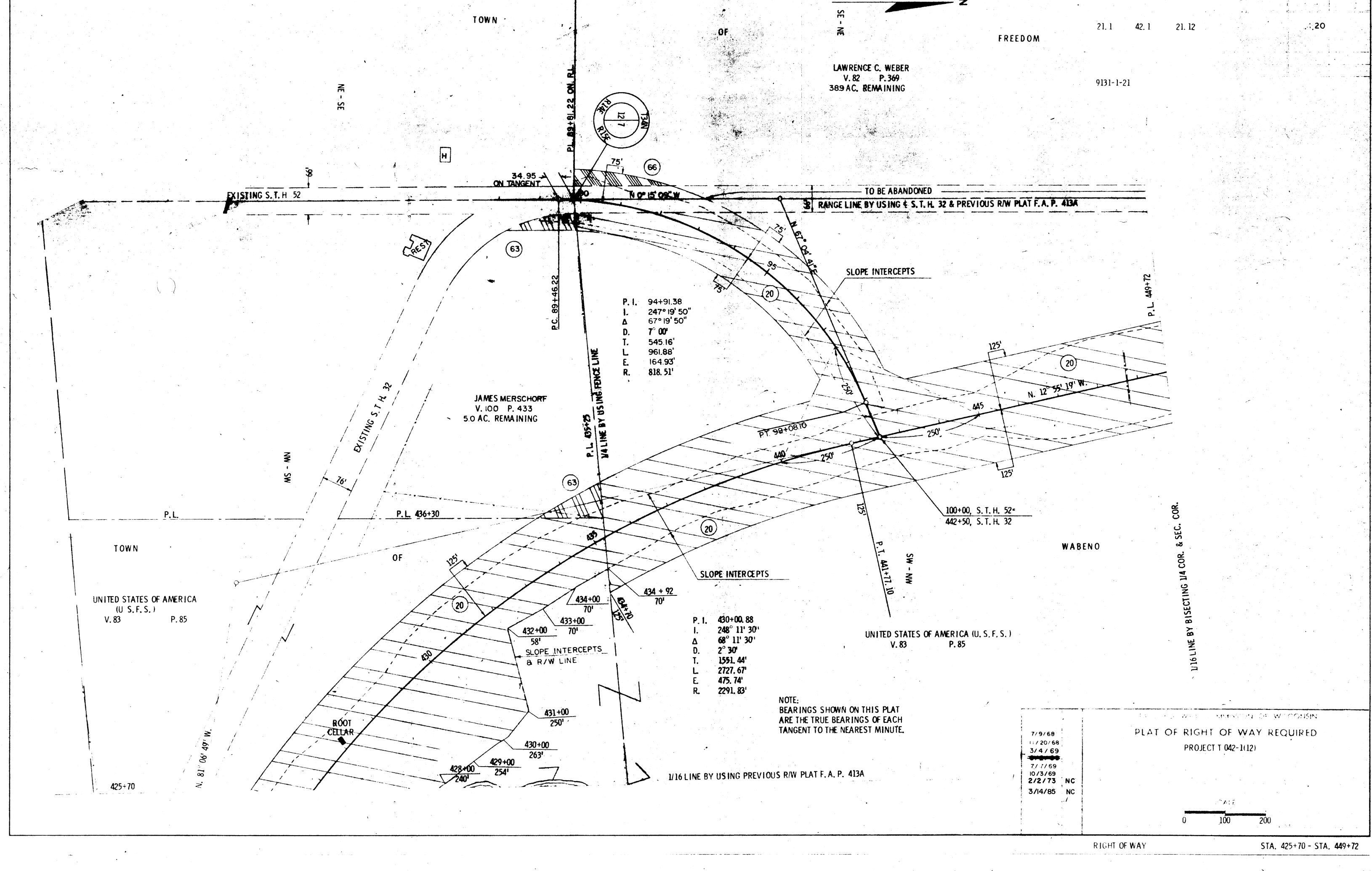


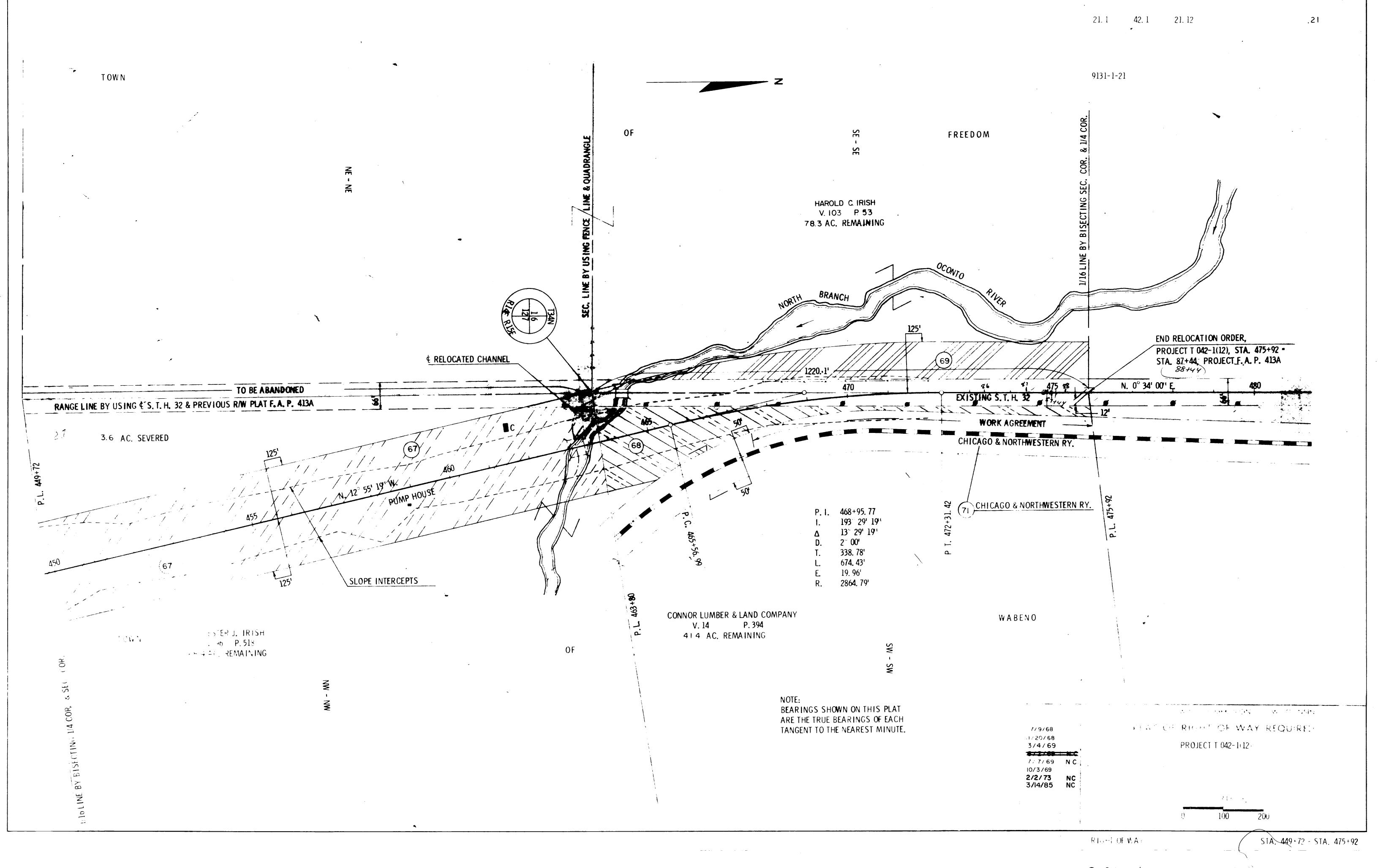




9131-1-21







9131-01-21 7040 1(12)

77 4